





REPORT TO THE COMMUNITY

APRIL 22, 2021

Compiled by Barry Dai | Gian Marco Visconti | Vandana Solanki

ACKNOWLEDGEMENTS

This study was started and completed on Treaty 7 territory. We give thanks to the First Peoples of this region, including the Blackfoot Confederacy (Siksika, Kainai, Piikani), the Tsuut'ina, the Stoney Nakoda Nations, and the Metis Nation (Region 3), who continue to make this place their home.

We would like to thank the Northern Hills Community Association for their support of this project, with special acknowledgement to Executive Director Yana Soldatenko and President Ian McAnerin. We are grateful to all the community stakeholders, including business owners, local organizers, and residents who shared their thoughts and wishes with us.

We would also like to thank our professor Fabian Neuhaus for encouraging us to push the boundaries of our planning education.

TABLES OF CONTENT

Acknowledgements	2
Statement from the Community Association	4
Introduction	5
1.1 About the Project	6
1.2 Project Timeline	7
Research	8
2.1 Community Context	9
2.2 Stakeholders Consultation	13
2.3 COVID Implications	14
2.4 Present Challenges	15
Platform	16
3.1 About the Platform	17
3.2 Maintenance & Interaction: Bang The Table	18
3.3 Maintenance & Interaction: Padlet	22
Collaborate	24
4.1 Community Workshop 1 Overview	25
4.2 Community Workshop 2 Overview	27
Visions & Narrative	29
5.1 Our Vision	30
5.2 Urban Storytelling	31
Transform & Implementation	32
6.1 Wishing Wall	33
6.2 Summary of Ideas	41
Reflection	43
7.1 Value of Wishing Wall	44
7.2 Success & Challenges	45
References	46

*This report is intended for double-sided printing.

STATEMENT FROM THE COMMUNITY ASSOCIATION

NORTHERN HILLS COMMUNITY ASSOCIATION STATEMENT ON THE ONE YEAR ON (OYO) PLANNING AND COMMUNITY FOR THE PANDEMIC DESIGN STUDIO

This COVID pandemic has changed so many things. Businesses, jobs, economies, lives, and the way we connect and interact with each other, the way we keep and maintain our community connection. It affected us as an organization who services its community, its residents. We had to learn HOW we can now safely reach, connect, engage, and support our residents across all ages, mediums, and spaces.

Together with the Graduate students from School of Architecture, Planning, and Landscape (SAPL) in University of Calgary and Federation of Calgary Communities, through this collaborative project we were able to analyze, learn, and create ways we can shape the impact of this pandemic on our community.

Throughout the course of this project, we have seen how our community has been inspired to imagine, think, hope, and get excited about what could be done to bring more neighbourhood exchange, inclusion, and sense of belonging by activating community spaces in the community. This project findings will be analyzed and applied towards our various projects, events, and programs.

Northern Hills Community Association (NHCA)



1. INTRODUCTION

ABOUT THE PROJECT

Plan Together was a collaborative engagement project between Planning students at the University of Calgary and the Northern Hills Community Association (NHCA). Our goal was to encourage greater social connection and to seek planning solutions to the challenges posed by the COVID-19 pandemic.

Working in partnership with the NHCA and in consultation with other associated stakeholders, we conducted a 4-month study aimed to collect ideas on what improvements could be made to the urban conditions of Northern Hills. Variably, throughout the engagement process, we explored ways to enhance parks and pathways, beautify the neighbourhoods, and create a platform to share stories about the community.

PROJECT TEAM



Barry Dai

Graduated with a Bachelor of Fine Arts in Visual Arts from the University of Windsor, Barry continued to pursue the Master of Planning at the University of Calgary. He is interested in urban design, placemaking, and other topics that focus on the relationship between people and space.



Gian Marco Visconti

Gian Marco holds a Bachelor of Arts and a Master of Library and Information Studies from the University of Alberta. His interests as a planner include public art and placemaking, urban ecology, and storytelling.

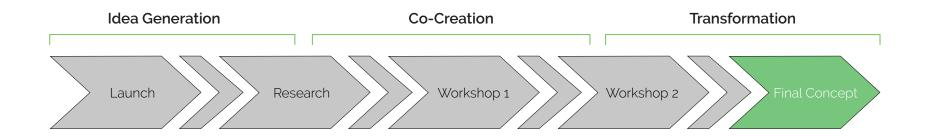


Vandana Solanki

Vandana holds post-graduate degrees in Geography, and Regional Planning from India. She believes that the future of a nation relies on the way we carry out the development in cities, towns and rural settlements. She is inclined towards creating liveable places informed by the local communities.

PROJECT TIMELINE

The Project began in January 2021 and developed over three major stages: Idea Generations, Co-Creation & Transformation.



Major milestones included:

January 16, 2021 - Launching of our web platform (ptnh2021.ca) and initial engagements

February 10 to February 28, 2021 - Conducting our first workshop with the community, focused on gathering general ideas from the residents

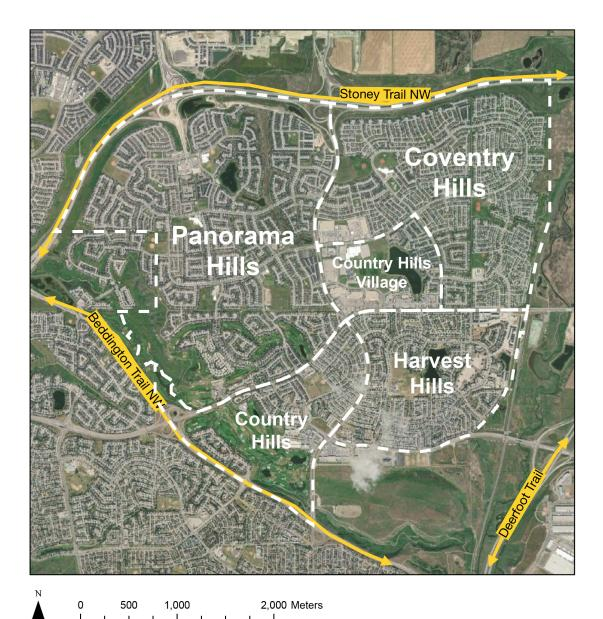
March 19 to April 11, 2021- Conducting our second workshop with the community, focused on designing pathway interventions together

April 11 to April 22, 2021 - Installing a Wishing Wall in the community in both physical and virtual space



2. RESEARCH

COMMUNITY CONTEXT



PROFILE

57,000 residents 40% immigrant population

Most common languages spoken

- English
- Cantonese
- Mandarin
- Tagalog

5 distinct neighbourhoods

- Country Hills
- Country Hills Village
- Coventry Hills
- Harvest Hills
- Panorama Hills

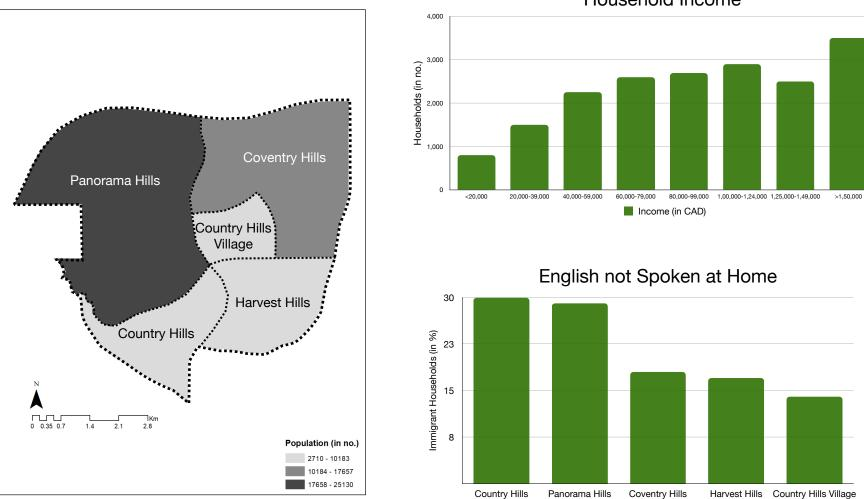
Abundance of blank fences

Home of the longest mural in Canada

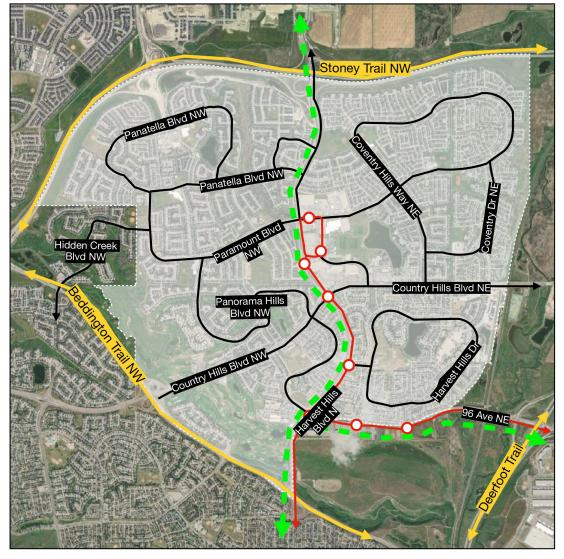
Northern Hills Community is a part of NW and NE quadrant of the city. It is surrounded by Deerfoot Trail to the East, Beddington Trail to the West and South, and Stoney Trail to the North.

DEMOGRAPHICS

As per the Census (2016), the Panorama Hills constitute maximum population in the community, followed by Coventry Hills. Northern Hills homes mostly middle-income group residents.



Household Income



2,000 Meters

1,000

500

CONNECTIVITY

Northern Hills is well connected with other parts of the city through well-laid network of streets and public bus transit (only 13% residents use transit).

No LRT at present, however, the upcoming Green Line LRT is expected to fulfil the accessibility requirements of the residents.


Established network of local pathway, and it's proximity to the Rotary Mattamy Greenway and the Bow River Pathway, presents a good scope for enhancing the walkability in the community.

Bikeway network is available in just a few parts only.



PLANNING HISTORY

The community is a part of new development in Calgary and was set up between 1990 to 2000. Country Hills, Harvest Hills and Country Hills Village were the first few communities set up in 1990, followed by Coventry Hills in 1991, and Panorama Hills in 1997.



During 1960s, Calgary added large quantities of land under its municipal limits. In this period, Calgary began its momentous shift to a suburban form, identified as "the age of the developer". The Private developers were given the opportunity to build and finance their own subdivisions. While developing the sub-divisions, the private developers prioritized cars over pedestrians. All these 5 neighborhoods were developed in silos and walkability aspect was missed out. With the passage of time, when families started expanding, residents felt the need for public transit. Public transit was supplied later, however, walkability, dog park, and missing sidewalks are a few concerns which are currently present in the community.

12 | RESEARCH

STAKEHOLDER CONSULTATION

The key stakeholders for this project include the following:

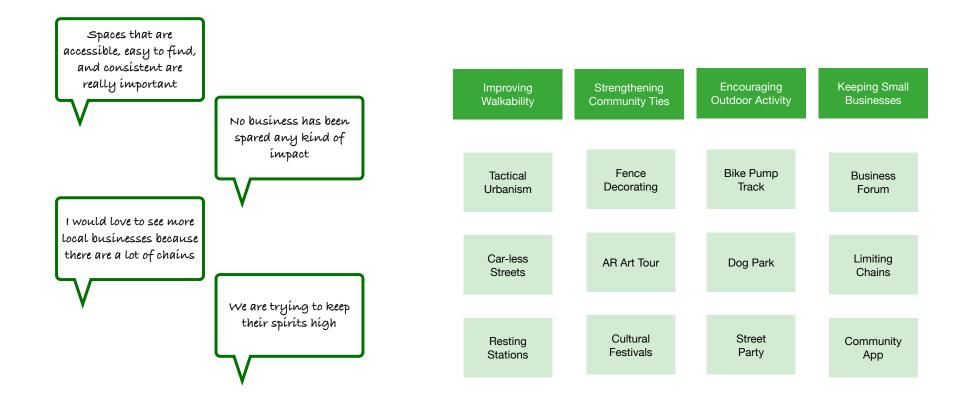
- 1. Northern Hills Community Association (NHCA)
- 2. Vivo for Healthier Generations (Vivo)
- 3. Local Business Groups:
 - Cory Lomsnes RE/MAX
 - Panatella Dental Clinic
 - Bytetools
 - Metta Yoga
 - Kumon Panorama Hills
- 4. Community Interest Groups:
 - Office of Michelle Rempel, PC MP
 - Northstar Residents Association
 - North Calgary Cultural Association
 - New Beginnings Church

Regular biweekly meetings were kept with the NHCA throughout the entire engagement process to ensure they were current on all the activities of this project. However, in January, we conducted shorter, focused consultation meetings with other stakeholder groups to help inform the topic of our workshop series.

COVID IMPLICATIONS

These consultations helped us understand the community's aspirations and challenges in the current moment, such as:

- Addressing lack of organizational space
- Improving outdoor recreational space
- Supporting local business over chains
- Combatting feelings of isolation



PRESENT CHALLENGES

At present, the major challenge for NHCA is to integrate 57,000 residents living in five different neighbourhoods as one entity. The enormous scale of the community and its history of developing in silos has led to a major planning constraint: the uneven distribution of institutional resources.

For example, the Northstar Residents Association operates in Panorama Hills with independent funding. Other community groups, such as Creating Coventry, create programming within single neighbourhoods but do not intervene in others. Additionally, amenities in one location may not be accessible to the large majority of residents.

This issue of scale in Northern Hills has potential to further erode social connection in the community.



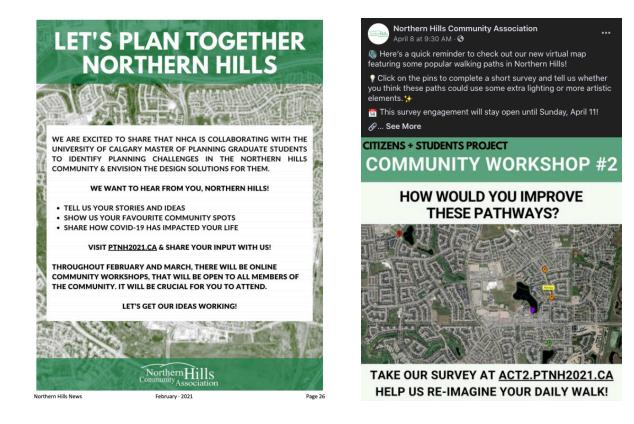
3. PLATFORM

ABOUT THE PLATFORM

The COVID-19 pandemic significantly impacted our social interactions, shifting all engagement activities from in-person to online only.

The main platforms we used to build our engagement activities were Bang the Table and Padlet. We used Bang the Table to create our main website (http://ptnh2021.ca), where we provided project updates and gathered community feedback. Padlet was used for conducting community workshops and other focused interactions, such as the virtual wishing wall. Throughout the project, we actively maintained these online pieces and experienced meaningful interactions with the residents.

The Community Association played a critical role in promoting our platform, helping us reach out to residents through their community newsletter and social media channels.



MAINTENANCE & INTERACTION: BANG THE TABLE

SUMMARY OF THE WEBSITE TRAFFIC

Our website saw a total of 1200+ visitors. 100 of those visitors were engaged in our polls, surveys and other interactive activities.

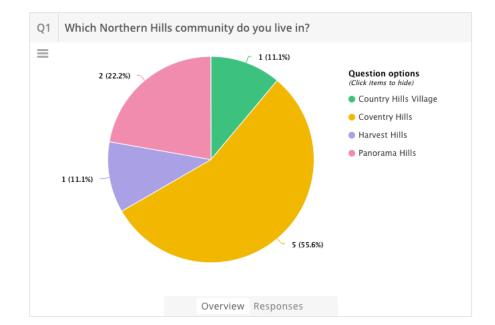
TRAFFIC

Definitions of Visitors

- Aware Visitors (551) had made at least single visit to the site
- Informed Visitors (263) taken further visit and clicked on something
- Engaged Visitors (100) engaged in poll, surveys, made any submission, etc.

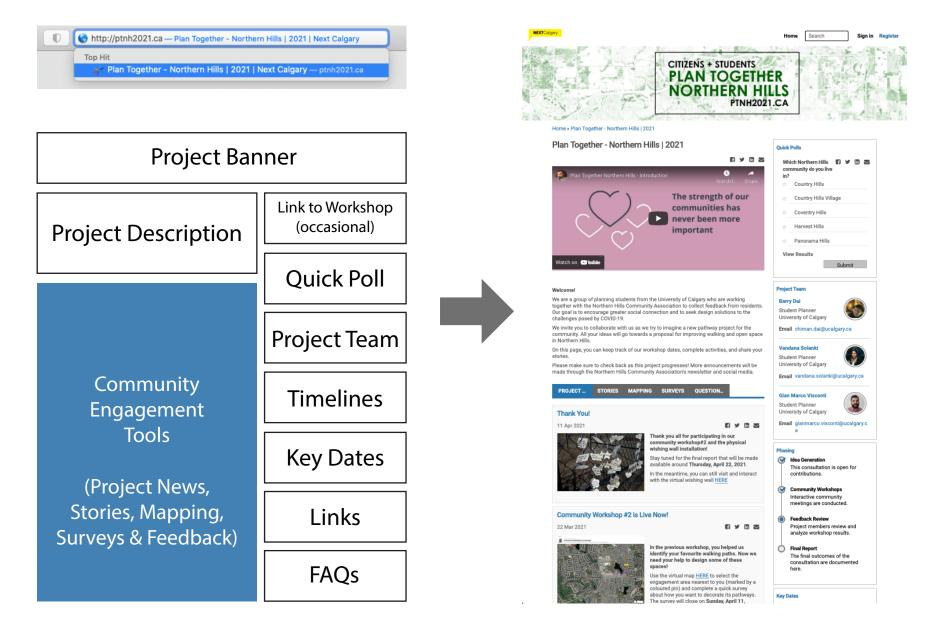


* Select a section of the graph to zoom

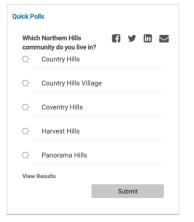


Based on a quick poll on the website, most visitors claimed they live in either Coventry Hills or Panorama Hills.

PLATFORM LAYOUT & ENGAGEMENT TOOLS



SHOWCASES OF SAMPLE ENGAGEMENT TOOLS



Community Workshop #2 is Live Now!

22 Mar 2021



In the previous workshop, you helped us identify your favourite walking paths. Now we need your help to design some of these spaces!

A y 🖬 🗹

Use the virtual map <u>HERE</u> to select the engagement area nearest to you (marked by a coloured pin) and complete a quick survey about how you want to decorate its pathways.

БУ

in 🖂

The survey will close on Sunday, April 11, 2021.

Where in Northern Hills do you like to

Project News

Share your community stories & memories

- · How would you describe living in Northern Hills?
- What are some memorable moments you've had in Northern Hills?
- · What do you like or dislike about Northern Hills?

Please use the following submission box to share with us your community stories & memories.

(If possible, please include which neighbourhood you live in. Thank you!)

Start your story by providing a title

Quick Polls



All fields marked with an asterisk (*) are required.

1. What was your employment status before the onset of the COVID-19 pandemic? (Before March 1, 2020)

	Choose an option
	Employed full-time
2.	Employed part-time
	Self-employed
	Student

Surveys

walk? less than a minute



Mapping

Questions or Comments?

If you have any other questions or comments regards the project, feel free to use the submission box below.

We are updating the platform regularly and your feedbacks would mean a lot to us!

Thank you!

Ask a specific question		
		Submit

Questions

DESCRIPTIONS OF ENGAGEMENT TOOLS

Types of Engagement Tools	Purpose
Quick Polls	To study where the community members come from, also act as a warm-up exercise for engagement tools
Project News	Act as a platform to release the announcement and updates regards the project
Stories	Invite residents to share their community stories and memories living in the Northern Hills
Surveys	Collect data and responses with a set of formal questions
Mapping	Provide a set of questions and ask the residents to help identify areas for implementation by pinning on maps
Questions	To clarify any questions raised by the residents

SUMMARY RESULTS OF ENGAGEMENT TOOLS

Types of Engagement Tools	Number of exercises created by the project team	Result	Number of Participants
Quick Polls	1 poll	43 responses	43
Stories	1 question	3 stories	3
Surveys	8 surveys	68 submissions	47
Mapping	8 mapping exercises	107 pins	25

In addition to these engagement tools, we set up a project email to answer inquiries from the community members. Through this channel, we heard concerns over road safety, new recreational facilities, and other concurrent engagement projects, etc. Overall, the interactions with the community members were very positive.

MAINTENANCE & INTERACTION: PADLET

SHOWCASES OF PADLET BOARDS BEING CREATED

Community Workshop 1 - http://act.ptnh2021.ca

padlet					💬 🚍 REMAKE 🍬 SHA	s 🕸 \cdots 🧰
Plan Together Norther Community E Have a question or con	n Hils + 6 + 1m Discussion Board nment? Double click anywhe	- Plan Together re on the screen or click the	Northern Hil	Is - Workshop 1 right to add a post-it note t	o the board.	
			Have a comm the project or message for t	a	Click here if you want to know more about the project!	Click here if y to go back to workshop ind
	l've enjoye	d ha fara	Let us know by note to this boa	adding a	E	We were a set for a set of a s
Beach Volleyball Courts. Panorama has	little library Hills Hub			2	Plan Together - Northern Hills Welcome! We invite you to coll next calgary	Index Page - Plan' Plan Together is a paclet
nice private ones. Something similar would be nice.				THANK YOU EVERYONE!!!!		
Q 1		How is everyone doing? ?		There will be a second workshop coming up which will be host via Zoom. Stay tuned! - PT Team	NH	
Outdoor fire pits be nice. Like in t picture.			a 1			
I would like to see outdoor Pickleball courts near Vivo.	Pi	cnic Tables		Paved path needed just west of 151 Country Village running N-S between Country Village Rd NE and the pond path. Just west	at	


Community Discussion Board



"What street decorations do you like?" Board



Workshop 1 Index Page

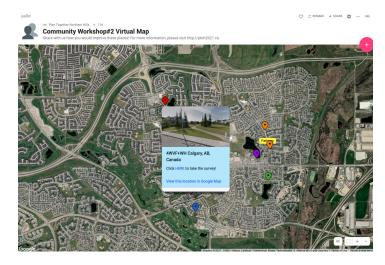


"Let's brainstorm some ideas for the community!" Board

There were links back to the Bang The Table platform where the activities of mapping and survey held.

SHOWCASES OF PADLET BOARDS BEING CREATED

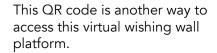
Community Workshop 2: Virtual Map - http://act2.ptnh2021.ca



Wishing Wall - http://wish.ptnh2021.ca

Add your wishes below! For more information, visit htt		-X - X - X	x x x	X
What is your wish for the future? or What are your hopes for the community?	PUMP TRACK!! Excellent for bikes, scooters and skateboards	 lemonade stand fundraiser for kids adults and people with disabilities 	More senior friendly facilities!	X
To make a wish, double click the screen or click on the + icon in the bottom right	$\langle \times \rangle \rangle$	\times	$\langle \rangle \rangle \rangle$	X
Indoor green space for public use	A love for diversity	Indoor walking facility	A dog park.	X
XXXXX	Y Y Y	$Y \vee V \vee$	V V V Y	in,
Another Grocery Store In the past 3 years the growth of Coventry has added several thousand more people to the	Medical Lab A bloodwork and medical lab for the area would be helpful given the population in this area and	Sun screens/ Wind Screens around the pond behind Vivo There are little to no shade	Outdoor Rinks and Gathering Area PLEASE LOVE what the Rosemont Community Association has	X
area. We also service the new development areas that are still lacking their own grocery stores. We have Superstore and	the increasing populations in the surrounding area. The closest ones are in Beddington and Airdrie.	spots available around the pond ever since the renovation was done at the south end. Perhaps some shade sails at various	done with their outdoor rinks with one for casual skating, a mini one with mini nets even for little people to play hockey AND	X
	ALBERTA PRECISION		a full size rink with nets for the big hockey players - this is an AWESOME rink and something	$\langle \rangle$
growing demand.	LABORATORIES Leaders in Laboratory Medicine	Something like this over some of the current benches might work.	that we desperately need in our area. They even have a fire pit! A GREAT family gathering place	





How would you improve this pathway? [Country Hills]

Cc.nextcalgary.ca

PLAN TOGETHER NORTHERN HILLS

11:24



- Country Hills Golf Cours Adjacent Pathway

All fields marked with an asterisk (*) are required.

1. What does this space need? *

More Lighting

More Artistic Decorations

2. Choose a specific decoration you'd like to see! *









4. COLLABORATE

COMMUNITY WORKSHOP 1 OVERVIEW

Date: February 10 to February 28, 2021

INTENTION

To create interactive activities that would reveal residents' likes and dislikes about the community, as well as their views on what amenities were available or lacking. All residents of Northern Hills were invited to participate and we promoted the workshop using the NHCA's social media channels.

METHODS

During this workshop, we built an online portal using Padlet where participants could access all activities simultaneously and complete them on their own time. Residents were asked to complete the following exercises:

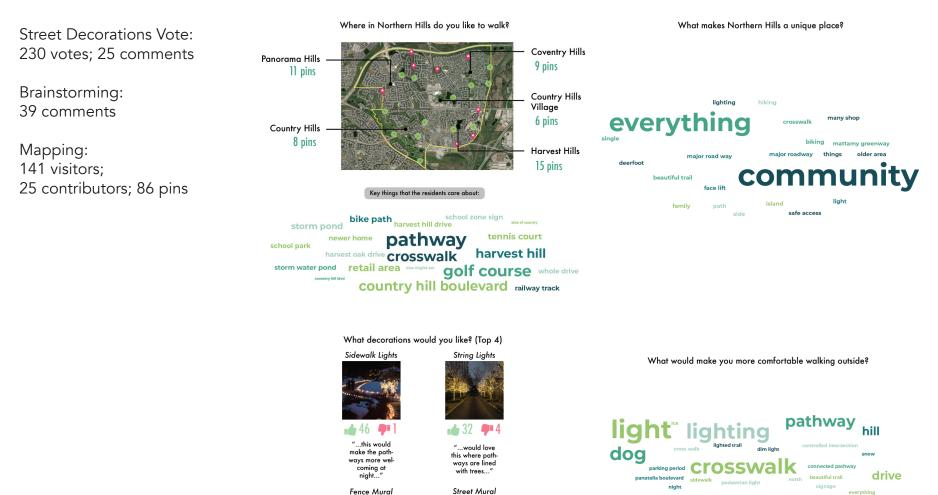
- Voting on a list of potential street decorations
- Brainstorming about the community's uniqueness and walking conditions
- Locating special places on a map

TAKEAWAYS

This workshop helped us identify some major key concerns of the community, such as safety, visual appeal, and sustainability. We received very positive responses to proposing the idea of additional lighting and other arts-based interventions and we learned that the community generally values its outdoor spaces.

Plan Together Northern Hills Plan Together Nor Plan Together Northern Nor	orthern Hills - Workshop 1	dents at the University of Galgary and the Nor	them Hills Community Association. Our goal	l is to encourage greater social connection an	d to seek planning solutions to the challe
Introduction	Activity 1.	Activity 2.	Activity 3.	Activity 4.	Activity 5.
Have something to say? Click HERE to join the Community Discussion Board	What street decorations do you like? We want to know what kinds of artistic features would make your	Let's brainstorm some ideas for the community! To wrap up this workshop, we have a few questions to reflect on.	Can you show us on a map? We need your help to map your favourite walking route and your pre-COVID commute.	What neighbourhood spots are interesting to you? Show us the parts of your community that delight youor	What would you like to see in in your public spaces? This is your chance to show us what kinds of outdoor spaces you
Thank you for joining our virtual workshop! Please explore the activities posted here. We'll be releasing new	neighbourhood walk more interesting.	Instructions 1) Click HERE to access our community discussion board	Instructions Follow the links below and add some ping to the map	confuse you. Instructions 1) Go for a walk in your	No. We invite you to use your drawing skills to show us what kinds of activities and programs you like.
activities every few days.	1) Click HERE to access our decoration board	2) Answer the questions as best you can. All contributions are	Map 1. Where in Northern Hills do	neighbourhood (or take a virtual walk using Instant Google Street View, etc.)	Drawing Template
on your own time. This page will remain open until	2) Vote for your favourite street decorations and post a comment	valued	Map 2. What was your commute like pre-COVID? LINK	2) Take a photo (or screenshot if you prefer to walk virtually) for each	
February 23, 2021. Your ideas will go towards a proposal for improving the pathwars and parks in Northern	*Video Tutorial		*Scroll down for the mapping tool tutorial (available in video and text format)	of the following categories: - Something Beautiful - Something Memorable - Something Stance	Template_DrawingChallenge.PTN+C0021
Hills. If you have any questions, please	• <u></u> })/,	Normality Normality Normality Normality Version Normality Normality Normality Normality Version Normality Normality Normality Normality Normality	*Video Tutorial	- Something Funny 3) Click HERE to submit your	PDF document padlet drive
reach out phh2021@gmail.com	Decorate the Street Tatorial by Vandenas Selenki YosTube	Share your Ideas by Verdanas Solanki YouTube		or email them to strih2021@sameil.com	1) Download the drawing template above
*Intro Video				*Visual Example	 Print out the PDF file and draw on it using pens or pencils
versed current			Map the Area Tutorial by Vandanaa Solanki Vandanaa	Libert I	Or draw on the PDF file using digital software

WORKSHOP 1 SUMMARY



1 28 2 2

"...I like this but what is the lon-

🛻 29 🛛 🔎 O

"...would be nice chance for NH res-

idents to contribute

artistically..."

gevity for this artwork?" Key takeaways: Community values lighting and artistic/visual appeal, and sustainability for design.

controlled crosswalk

Key themes: 1. Diversity of communities 2. Trails for walking and biking 3. Access to services & amenities

leash dog park

trai

harvest hill drive

harvest oak view

school

busy road

everything

leash

school field

pedestrian crossing light

COMMUNITY WORKSHOP 2 OVERVIEW

Date: March 19 to April 11, 2021

INTENTION

To take the community's brainstorming ideas and apply them to specific physical locations. Because of the relative safety of outdoor activity during the pandemic and the fact that many residents expressed their appreciation for outdoor amenities, we created a series of activities designed to reimagine some of the most popular pathways.

METHODS

This workshop consisted of two components: the online survey and virtual map, and a series of Instagram quick polls, which targeted the locations on the right.

We asked residents of each respective neighbourhood to:

- Determine whether the pathway required more lighting or more artwork
- Suggest a specific decoration they would place on the pathway
- Consider what activities they would like to do in the space
- Propose alternative intervention strategies

The Instagram posts were an opportunity to scale down further and to ask residents for their opinion on specific interventions strategies.

TAKEAWAYS

This workshop gave us a clearer picture of how street decorations and other interventions could be implemented in key walking locations across the community; however, at this point, we experienced a turning point and decided that proposing a series of physical interventions would not be enough to address the issue of social cohesion that we established at the beginning of the engagement process. This realization set the tone for the development of our final concept.





Country Hills Golf Course Pathway Country Hills Village Pond Pathway





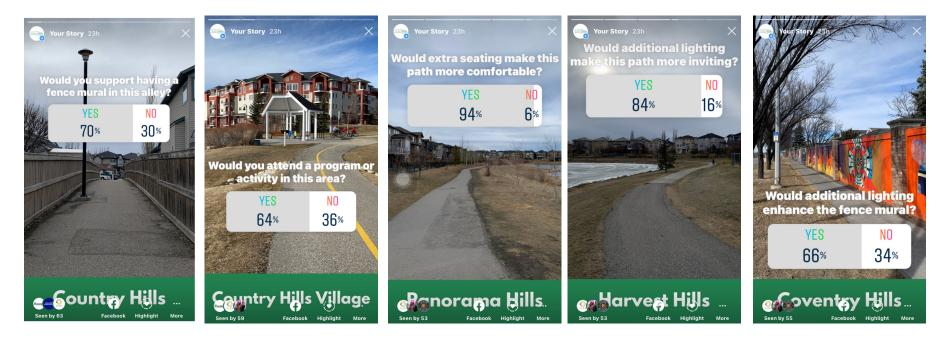
Panorama Hills Pond Pathway Harvest Hills Pond Pathway



Coventry Hills Fence Mural Pathway

COLLABORATE | 27

WORKSHOP 2 SUMMARY



What kinds of activities would you like to do in these areas?



What ideas do you have for these areas?





5. VISION & NARRATIVE

OUR VISION

The culture of quarantining and physical distancing that has emerged as a result of the COVID-19 pandemic has left a deep mark on the social wellbeing of many communities, disrupting the level of human interaction that is possible with our loved ones. The vision of the Plan Together project began as a process of getting to know the Northern Hills community and the way its residents have coped with these ongoing challenges, and it evolved over time to be a vehicle for cultivating a greater sense of community despite the damage done to our social networks.

In the context of urban planning, sense of community carries many meanings but the most relevant definitions to this project include: feelings of attachment, social interaction, and urban form (Beske, 2007). Attachment refers to our ability to assign and retain memories of our surroundings. Social interaction refers to the quantity and quality of our encounters with other people and objects in our environment. Finally, urban form refers to the level of personal comfort we feel while inhabiting a particular space.

As this engagement process came to a close, we imagined a way to use our findings to repair the damage done to the sense of community in Northern Hills as a result of COVID-19, and to strengthen the bonds between the highly individualized neighbourhoods which comprise the community as a whole. Our hope was to develop a framework for community building that could encompass the enormous scale of this community that could be applied many times over, in many ways.



URBAN STORYTELLING

Storytelling is a powerful tool for creating active citizenry that is already employed in the planning process; however, historically, it has mainly been used to persuade the public into accepting the planner's future vision (Taylor & Wei, 2020). Our vision was not based in the idea of imposing solutions on the community. We wanted to spark dialogue as a means to empower residents to identify and develop solutions to issues as best suits their own needs. We wanted to allow space for the community to tell its own story and build community capacity, or the potential to define and address issues collectively (Taylor & Wei, 2020).

Rather than taking a traditional needs-based approach to planning in the community, which focuses on identifying deficiencies and elevates the opinions of outside experts, we opted for an asset-based strategy, which focuses on mapping available features and restores agency to the residents.

Needs-Based

- Identifying deficiencies
- Prioritizes the outside expert
- Disempowers communities

Asset-Based

- Identifying existing features
- Prioritizes active citzenry
- Empowers communities



6. TRANSFORM


WISHING WALL

DESCRIPTION

The Northern Hills Wishing Wall was a public art installation we built in the community to invite residents to share their wishes and reflections on the place they live. This installation was completed with permission and assistance from the NHCA and the City of Calgary.

We drew inspiration from both the traditional Japanese practice, wherein Shinto and Buddhist worshippers write prayers and wishes onto wooden plaques (Reader, 1991), and contemporary interpretations of the idea.

The many fences that can be found throughout the community provided the perfect canvas to implement this idea. Many fences are bland elements of the urban fabric that detract from the visual appeal of the street. The Wishing Wall transformed these mundane structures into something new and exciting.



DESIGN CONCEPT

The Wishing Wall serves two purposes:

- 1. Using artwork to transform and give identity to a physical space
- 2. Collecting ideas and stories from the community

The wall was designed to focus more on process rather than achieving a particular end goal: it was dedicated to the stories the residents wanted to tell. We wanted the residents to have a chance to reflect on their experience living in the community and to guide the conversation of future growth.

In the long-term, our hope is that the NHCA will adopt the Wishing Wall concept as a communication strategy to inform future growth in the community. With consistent implementation, the Wishing Wall could serve as a public think-tank.

LOCATIONS

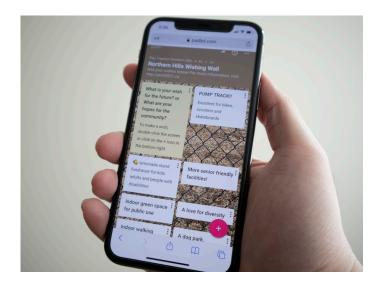
Both sites were chosen for their central location and high foot traffic. These areas serve as a hub where residents shop, work, and play. They also contain active trails for biking and walking. The pond is a recognizable landmark but it lacks character and identity.

In both locations, we took fence structures that were bland and intimidating, and tried to make them more visual appealing by adding a more human touch to them.



EXECUTION





Physical Components	Virtual Components
 Plywood Pieces (around 6 x 6 x 0.2 cm) Nylon Zip Tie (Length: 15cm) Sharpie Pens Poster with QR code *Pipe cleaners to enhance visibility (optional) 	 Virtual Wishing Wall website on Padlet A QR code that links to the virtual wall

The wall took up both physical and virtual space. The physical portion was populated with the ideas we had gathered during the past 4 months of workshop activities. With respect to COVID-19 restrictions, residents were asked to contribute more wishes and ideas to a virtual wall, ensuring safe and accessible participation.

On the physical site, we arranged the wooden pieces into positive greetings, such as "HI" and "HELLO," to capture the attention of passersby. A poster containing a QR code was placed next to the installation to allow visitors to access the virtual wall.

PHOTOS OF INSTALLATION (SITE A: NEXT TO THE NORTH POINTE BUS TERMINAL)



PHOTOS OF INSTALLATION (SITE A: NEXT TO THE NORTH POINTE BUS TERMINAL)



PHOTOS OF INSTALLATION (SITE B: NEAR THE CENTRAL POND AREA)



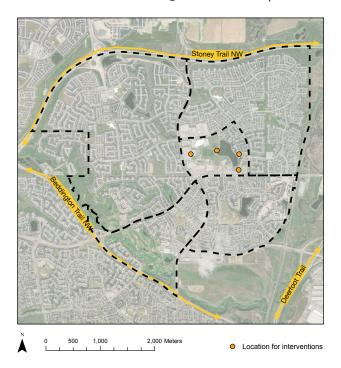
PHOTOS OF INSTALLATION (SITE B: NEAR THE CENTRAL POND AREA)

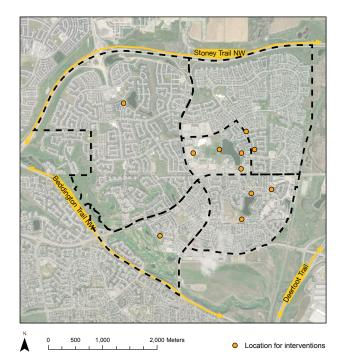


FUTURE IMPLEMENTATION STRATEGIES

Future implementation of this arts-based communication strategy could follow two models:

- Centralized: the wishing walls remain in the central area surrounding Country Hills Village
- Decentralized: the wishing walls are dispersed to all communities





A centralized approach emphasizes the centre as a key gathering place for the community as a whole. However, a decentralized approach would underline the differing contexts and assets of each neighbourhood.

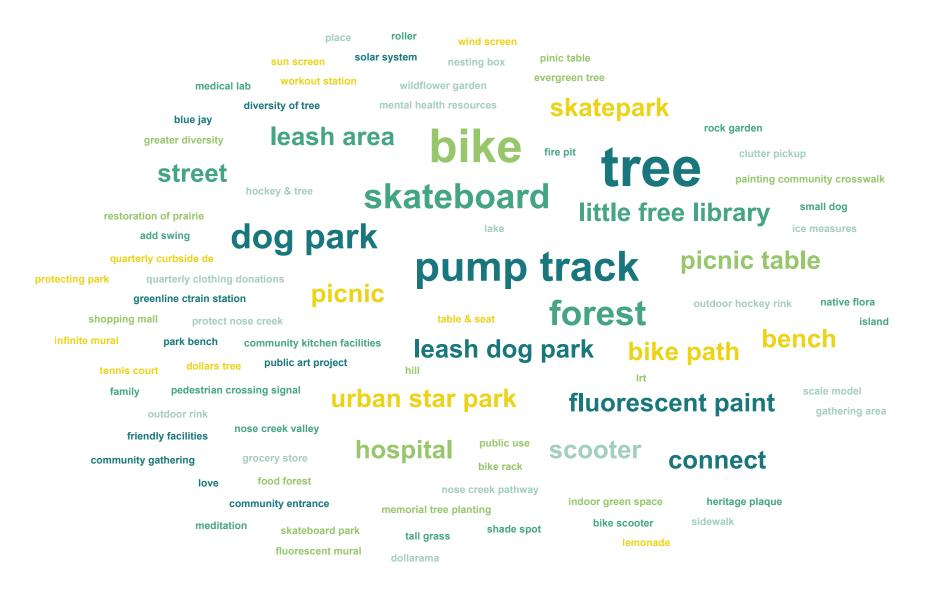
In the end, the location may not be as important as the practice itself. We propose that, should the Wishing Wall be implemented, it should be done regularly. The themes and topics of wishing wall are not limited to the planning issues as we have used it for this project: the Wishing Wall could also be adapted to explore other topics with more personal relevance to the community.

40 | TRANSFORM

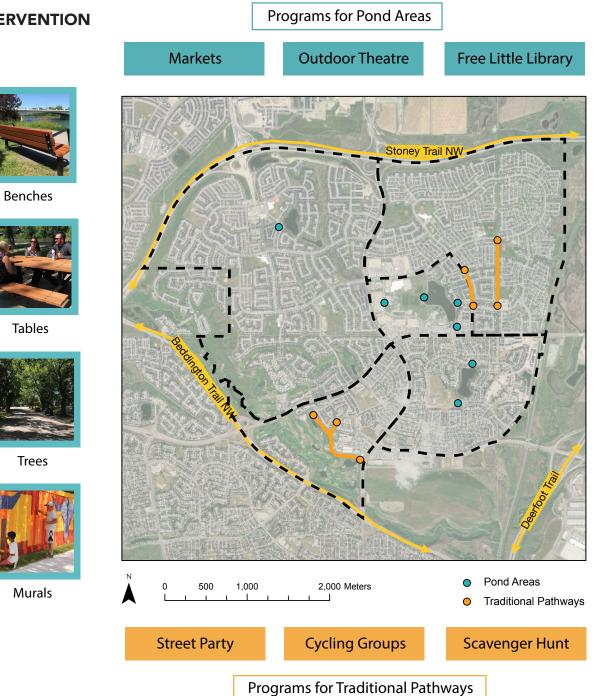
SUMMARY OF IDEAS (SUGGESTED THROUGH PROTOTYPE OF THE WISHING WALL)

In the event the Northern Hills community is unable to conduct another Wishing Wall, these are the ideas we were able to generate together with the residents for future consideration:

Virtual Wishing Wall: 30+ sticky notes from community members



POSSIBLE SITES FOR INTERVENTION





Lighting



Art & Sculpture



Painted Pathways



Planted Flowers



7. REFLECTION

VALUE OF WISHING WALL

The Wishing Wall has value as an art piece by:

- Creating an identity for the space around it
- Transforming a mundane feature of the environment into something that can leave an impression
- Reflecting the thoughts and desires of the community in the moment

The Wishing Wall has value as a planning tool by:

- Allowing social interaction during a time of uncertainty and restriction
- Encouraging a sense of ownership over the community's growth
- Being accessible to all residents



SUCCESS & CHALLENGES

Overall, we feel this project succeeded in reaching all neighborhoods in the community and attempting to create dialogue with the community as a whole. We are grateful for the support of the NHCA in carrying out this project and would not have had the opportunity to realize a physical intervention without their assistance in obtaining permission.

If we had the chance to redo this project from the beginning, we would have made a greater effort to capture a larger portion of the total population. We would have liked to build more direct engagements for the various ethnic and cultural groups in the area, and conduct more workshops in real time. Finally, there were many opportunities to partner with more community interest groups that we did not have the time to arrange. These changes would have allowed us to build a closer relationship with the community.

We hope our proposal for the Wishing Wall in the Northern Hills community, and the small collection of feedback with gathered, will have a meaningful impact on its future development.





8. REFERENCES

REFERENCES

BIBLIOGRAPHY

Beske, J. (2007). How urban form effects sense of community: a comparative case study of a traditional neighbourhood and conventional suburban development in Northern Virginia. Retrospective Theses and Dissertations, I4669.

Foran, M. (2009). Expansive discourses: Urban sprawl in Calgary, 1945-1978. AU Press.

Mager, C. & Matthey, L. (2015). Tales of the city. Storytelling as a contemporary tool of urban planning and design. Articulo, 7.

Reader, I. (1991). Letters to the gods: The form and meaning of ema. Japanese Journal of Religious Studies, 18(1), 23.

Taylor, C. & Wie, Q. (2020). Storytelling and arts to facilitate community capacity for urban planning and social work. Societies, 10(64), 64.

IMAGES

Heritage Park. (n.d.). [Photograph]. Farmers' markets in and around Calgary. https://www.avenuecalgary.com/Restaurants-Food/Farmers-Markets-In-and-Around-Calgary/

Ford City Neighbourhood Renewal. (n.d.). [Photograph]. Ford City group launches "I Wish This Was" campaign. https://windsor.ctvnews.ca/ford-city-group-launches-i-wish-this-was-campaign-1.2339492

Chennault, N. (n.d.). [Photograph]. Chain link is everywhere in downtowns. Here's how to dress it up. https://smallbizsurvival. com/2019/06/chain-link-is-everywhere-in-downtowns-heres-how-to-dress-it-up.html

Everyday Tourist. (2019). [Photograph]. 2018: The Summer of Murals (Northern Hills Mural Project). https://everydaytourist. ca/calgary-visitor-information/2018/10/8/2018-the-summer-of-murals-northern-hills-mural-projectnbspnbsp-dasz3-wyral

Everyday Tourist. (2020). [Photograph]. Staycation tip #3 explore your city's historic neighbourhoods. https://everydaytourist. ca/calgary-visitor-information/staycation-tip-3-explore-your-citys-historic-neighbourhoods

REFERENCES

Mount Pleasant Community Centre Association. (n.d.). [Photograph]. Campaign seeks to have 'The Dude' sculpture brought back to Dude Chilling Park. https://dailyhive.com/vancouver/dude-sculpture-dude-chilling-park

Parks Foundation Calgary. (n.d.). [Photograph]. Bench and picnic dedication program. https://www.parksfdn.com/ bench-and-table-dedication

Radio Canada & Williams, A. (2021). [Photograph]. Le festival Flying Canoë Volant 2021 prend son envol. https://ici.radio-canada.ca/nouvelle/1774722/canoe-volant-francophonie-autochtones-metis-culture-pandemie-covid-19

Studio Roosegaarde. (n.d.). [Photograph]. In a Dutch town, a glowing bike path inspired by Van Gogh. https://www.npr.org/ sections/parallels/2014/11/17/364136732/in-a-dutch-town-a-glowing-bike-path-inspired-by-van-gogh

Thinkstock. (n.d.). [Photograph]. Best plants for Calgary gardens. https://www.avenuecalgary.com/shopping-style/garden-ing-and-yards/best-plants-for-calgary-gardens/

Times Square Alliance. (n.d.). [Photograph]. Times Square New Year's Eve Wishing Wall. https://www.timeout.com/newyork/ things-to-do/times-square-new-years-eve-wishing-wall

This Life of Travel. (2019, January 22). I Wish.. [Photograph]. How to Make a Wish at the Japanese Temples - This Life Of Travel. https://www.thislifeoftravel.com/japan/2017/6/10/make-a-wish-japanese-wishing-temple-plaques

Thank You for your time reading this report. You can also visit https://cc.nextcalgary.ca/northern-hills-ds21w-vision for all archived engagement activities and workshops summary.